UNITARY PLAN UPDATE REQUEST MEMORANDUM

TO Warren Maclennan Manager Planning, Plans and Places - Regional, North, West and Islands



- FROM Alison Pye Senior Planner Plans and Places - Regional, North ,West and Islands
- DATE 19/04/2023
- SUBJECT Plan modification *in accordance with s581 (3) of the Resource Management Act* to the Auckland Council District Plan – Hauraki Gulf Islands section

This memorandum requests an update to the Auckland Council District Plan - Hauraki Gulf Islands section.

Reason for update: Implementation of Na measurement	ational Planning Standard 15 – helicopter noise				
Chapter	Part 13 Transport				
Section	Section 13.8 Rules – Helipads and airstrips:				
Changes to text (shown in underline and strikethrough)	At section 13.8 Rules – Helipads and airstrips:				
	- Amend Rule 13.8.2.2 to provide only for				
	airstrips, and insert a new Rule 13.8.2.3 to				
	address helipads, which reflects the prior				
	controls, except for removing a 3 day rolling				
	average.				
	13.8.2 Restricted Discretionary activities				
	<i>Helipads and airstrips (other thar those permitted in rule 13.8.1) where:</i> 1				
	2. The noise emissions from use of the helipad or airstrip comply with the following noise limits measured at or within the notional boundary of any noise sensitive activity (not on the same site):				
	a. Ldn 50dBA (3 day rolling average - where, as each new consecutive day is included in the calculated average, the last day of the period is deleted)				
	<u>3. The noise emissions from use of</u> <u>the helipad comply with the</u> following noise limits measured at <u>or within the notional boundary of</u> <u>any noise sensitive activity (not on</u> <u>the same site):</u> <u>a. Ldn 50dBA</u>				

Attachments	Attachment A: Implementation report Attachment B: Updated Hauraki Gulf Island District Plan text Part 13
Changes to spatial data	N/A
Changes to diagrams	N/A
•	helipad or airstrip.
	2. <u>The tourism benefits that</u> may accrue from the
	<u>Rule 13.8.2(3).</u>
	<u>meets or exceeds the</u> limits of acceptability of
	helinoise boundary
	1. <u>The extent to which the</u>
	<u>consideration of the matters set out</u> in 13.8.2 and the following matters:
	discretionary activity will include
	application for a helipad as a
	3 The council's assessment of ar
	2 3
	Areas
	Helicopter Landing
	Use Planning for
	Management and Land
	6807:1994 Noise
	limits of acceptability of table 1 of NZS
	meets or exceeds the
	helinoise boundary
	1. The extent to which the
	consideration of the matters set out in <u>13.8.2</u> and the following matters:
	a discretionary activity will include
	application for a helipad or airstrip as
	The council's assessment of an
	13.8.4 Assessment criteria for discretionary activities
	not comply with rules 13.8.1 or 13.8.2.
	Any helipad or airstrip that does
	13.8.3 Discretionary activities
	change proposed to Rule 13.8.2.
	consistent with (and consequential to) the
	that the assessment matter for helipads is
	assessment criteria for an airstrip, but to ensure
	discretionary activities to retain the same

Prepared by:	Text Entered by:
Alison Pye	Sarah El Karamany
Senior Planner	Planning Technician

Plans and Places - Regional, North ,West and Islands Signature: Ati B Signature: **Reviewed by:** Peter Vari Team Leader, Plans and Places - Regional, North, West and Islands Signature: Vari Signed off by: Warren Maclennan Manager Planning, Plans and Places -Regional, North, West and Islands Signature: Warrant Macliman .

Attachment A: Implementation report

National Planning Standard 15

Early implementation – Auckland Council District Plan Hauraki Gulf Islands Section

This document outlines and is a record of text amendments to the HGI Plan to implement National Planning Standards 15 as directed by the Planning, Environment and Parks Committee Resolution PEPCC2023/47 item a):

That the Planning, Environment and Parks Committee: a) whakaae / approve a plan change to the Hauraki Gulf Islands District Plan to urgently implement the National Planning Standard 15 for helicopter noise measurement with no averaging (as outlined in option 2 in the agenda report)

National Planning Standard 15 (NPS15) is one of 17 standards contained in the first set of National Planning Standards released 27 June 2016. The purpose of the first set of national planning standards (the planning standards) is to improve the efficiency and effectiveness of the planning system by providing nationally consistent structure, format, definitions, noise and vibration metric, electronic functionality and accessibility for regional policy statements, regional plans, district plans and combined plans under the Resource Management Act 1991 ('RMA').

NPS15 introduces a noise metric and is the official method for measurement of helicopter noise for New Zealand. NPS15 is a "mandatory direction" and requires that any rule in a plan to manage noise emissions must be in accordance with the mandatory noise measurement methods and symbols in the applicable New Zealand Standards listed in NPS15. The applicable NZS noise measurement method is the New Zealand Standard 6807:1994 – "Noise Management and Land Use Planning for Helicopter Landing Areas – excluding 4.3 averaging" (NZS 6807: 1994). In summary, NPS 15 requires that any rule for helicopter landing areas is in accordance with those parts of NZS 6807:1994 which are:

- Mandatory noise measurement methods and symbols, and
- Not part of '4.3 Averaging'.

Clause 4.2.1 (Recommended limits) is a mandatory part of NZS 6807: 1994, and requires helicopter operation to be conducted so that the daily limits specified in Table 1 are not exceeded. The noise limit proposed in the amended Rule (Ldn 50dBA) arises from clause 4.2.1 of NZS 6807: 1994, which states that:

Helicopter operations shall be so conducted that the daily limits specified in table 1 items (i) to (iv) are not exceeded at or within the boundary of the effected land uses shown in table 1.

Table 1 then specifies a limit of 50 (Ldn day-night average sound level dBA) for Residential (together with limits for other types of activities, and for night exposure). As clause 4.3 can no longer be considered, to ensure consistency with NZS 6807:1994 the averaging of the limit in Table 1 over a 3 day period (or longer) is not allowed under the NPS.

The amendment proposed will achieve consistency with Table 1.

The NZS 6807: 1994 does not apply to airstrips, as these are defined as land used for the take-off and landing of aircraft used for commercial purposes, and specifically do not include helipads. Given this, the proposal also amends Rule 13.8.2 so that there is no change in the treatment of airstrips.

The document below outlines the following:

1. reasons for early implementation of NPS15 (earlier than required);

2. what affect the new standard will have on the Auckland Council District Plan, Hauraki Gulf Islands Section (HGI Plan); and

3. the text amendments to be applied to the HGI plan text to implement this new standard.

In accordance with s58I(3) of the RMA the amendments to include NPS15 must not use the processes set out in Schedule One; and the amendments must be publicly notified not later than 5 working days after the amendments are made.

1. Early implementation of NPS15 (to the HGI Plan)

The majority of the National Planning Standards do not need to be implemented for 10 years and are intended to be incorporated through the AUP review commencing 2026.

The Planning, Parks and Environment Committee 30 March 2023 resolution PEPCC2023/47 has directed staff to implement NPS15 in the HGI Plan with urgency rather than wait until the AUP review commencing in 2026. This will ensure that the NPS15 is applied in the interim period until the HGI Plan is brought fully within the AUP (as part of the AUP review).

The early implementation of NPS15 in the HGI Plan responds to concerns expressed by some community groups and three local boards about the level of helicopter activity in the Hauraki Gulf Islands area. The relief sought by the concerned parties is for greater control to be applied in the assessment of new helicopter applications; and for widening of the scope for assessment of effects from helicopter activity that is a Restricted Discretionary Activity under the HGI Plan.

One area in which control can be increased in the HGI Plan is through early application of NPS15 to helicopter noise measurement. As NPS15 does not allow averaging to be used, this means that provisions in the existing rules of the HGI Plan which provide for averaging (using a 3-day rolling average) will be removed.

The text changes to the HGI Plan to introduce NPS15 are shown in section 3 below.

In accordance with s58I(3) of the RMA the amendments to include NPS15 must not use the processes set out in Schedule One. Further to this, the amendments must be publicly notified not later than 5 working days after the amendments are made.

2. Effects of this change

The impact of introducing NPS15 to the HGI Plan is that the noise limit for determining whether a helipad is a restricted discretionary activity under Rule 13.8.2 will change, from Ldn 50dBA calculated over a 3 day rolling average, to just Ldn 50dBA – ie the 3 day rolling average component will be removed from the Rule 13.8.2 in relation to the use of helipads, and the assessment criteria for discretionary activities will also be amended for consistency The amendment to Rule 13.8.2 has implications for determining activity status of a helipad application which are based on compliance with noise limits set by the HGI Plan. Compliance is required in order that an application is assessed as a Restricted Discretionary Activity. Otherwise the activity becomes a Discretionary Activity.

The impact of removing the 3-day rolling average will be that it makes it more difficult for helicopter applications to meet noise limitations set for Restricted Discretionary activities. The amendments to implement NPS15 (refer to section 3 below) will lift the bottom line for noise measurement assessing whether the noise standards are met.

In terms of activity status, the effect of removing the '3-day rolling average' will be to increase the minimum setback distance to the nearest nominal boundary by approximately 50m (factors such as helicopter type, flightpath, duration of ground idle and topography will determine actual setback distance); and /or reduce the maximum no of helicopter take-offs and landings able to be considered as a Restricted Discretionary Activity.

There may be a greater number of applications which cannot meet the noise limit and thereby become Discretionary Activities. The difference in the activity status is that the scope of assessment of effects for Discretionary Activities is unlimited, whereas the scope of assessment for Restricted Discretionary Activities is limited to the matters of discretion of noise effects and visual amenity effects from earthworks and helipad structure.

Note: The changes will affect new helipad applications only. It is important to note that the changes do not affect existing helipad consents – these consents have existing use rights in accordance with section 10 of the Resource Management Act 1991.

3. Text changes to the HGI Plan - Implementation of the new standard

The implementation of NPS15 in the HGI Plan will be achieved by replacing the existing noise measurement method in standard 13.8.2(2)(a) of the HGI Plan (which uses a 3-day rolling average) with the NZS 6807:1994 - excluding 4.3 averaging. This will strengthen the HGI Plan rules for helipads as outlined in section 2 above and will also align the HGI Plan and AUP in terms of the methodology used for measurement of helicopter noise.

The text changes to the HGI Plan to implement NPS15 are as follows:

At section 13.8 Rules – Helipads and airstrips:

- Amend **Rule 13.8.2.2** to provide only for airstrips, and insert a new Rule 13.8.2.3 to address helipads, which reflects the prior controls, except for removing a 3 day rolling average.

13.8.2 Restricted Discretionary activities

Helipads and airstrips (other than those permitted in rule 13.8.1) where: 1...

2. The noise emissions from use of the helipad or airstrip comply with the following noise limits measured at or within the notional boundary of any noise sensitive activity (not on the same site):

a. Ldn 50dBA (3 day rolling average - where, as each new consecutive day is included in the calculated average, the last day of the period is deleted)

3. The noise emissions from use of the helipad comply with the following noise limits measured at or within the notional boundary of any noise sensitive activity (not on the same site): a. Ldn 50dBA

77346860v1

- Amend **Rule 13.8.4** Assessment criteria for discretionary activities to retain the same assessment criteria for an airstrip, but to ensure that the assessment matter for helipads is consistent with (and consequential to) the change proposed to Rule 13.8.2.

13.8.3 Discretionary activities

Any helipad or airstrip that does not comply with rules 13.8.1 or 13.8.2.

13.8.4 Assessment criteria for discretionary activities

The council's assessment of an application for a helipad or airstrip as a discretionary activity will include consideration of the matters set out in $\underline{13.8.2}$ and the following matters:

- 1. The extent to which the helinoise boundary meets or exceeds the limits of acceptability of table 1 of NZS 6807:1994 Noise Management and Land Use Planning for Helicopter Landing Areas
- 2. ...
- 3. ...

The council's assessment of an application for a helipad as a discretionary activity will include consideration of the matters set out in 13.8.2 and the following matters:

- 1. <u>The extent to which the helinoise boundary meets or exceeds the limits of acceptability of Rule 13.8.2(3)</u>
- 2. <u>The tourism benefits that may accrue from the helipad or airstrip.</u>

Prepared by:	Text Entered by:
Alison Pye – Senior Policy Planner	Sarah El Karamany
Plans and Places, North, West	Planning Technician
and Islands	
Signature: Alicia Strain	Signature:
Reviewed by:	
Peter Vari, Team Leader, Plans and Places, Regional North, West	
and Islands	
signature: PVari	
Authorised by:	

Warren Maclennan

Manager Plans and Places – Regional , North West and Islands

Signature:

Warrant Macliman.

Attachment B: Updated Hauraki Gulf Island District Plan text Part 13

Page

Page

Part 13 Transport

Contents

		- 3 -
13.1	Introduction	3
13.2	Resource management issues	3
13.3	Resource management objectives and policies	6
13.4	Resource management strategy	8
13.5	Rules - notification requirements	11
13.6	Rules - site access	11
13.7	Rules - parking and loading	13
13.8	Rules - helipads and airstrips	

Tables and diagrams

Table 13.1	Number of parking spaces required	13
Table 13:2	Number of loading spaces required	15
Table 13.3	Dimensions for manoeuvring and parking spaces	17
Figure 13.1	Defined road boundary	12
Figure 13.2	Manoeuvring and parking space requirements	16
Figure 13.3	Preferred design envelope around parked vehicle	19
Figure 13.4	90 percentile car tracking curves	20
Figure 13.5	90 percentile truck tracking curves	21

	Plan modification annotations				
	X	indicates where content is affected by proposed plan modification x.			
		refer to plan modification folder or website for details.			
ļ	X	indicates where the content is part of plan modification x, which is			
		subject to appeal.			
		Underlined content to be inserted.			
		Struck through content to be deleted.			

Part 13 - Transport

13.1 Introduction

Connecting people, places, goods and services is an important issue in the islands. The transport system must cater for the movement of people and goods between the mainland and the Hauraki Gulf, between islands in the Hauraki Gulf, and around the islands themselves. The components of the transport system that connect people, places, goods and services include wharves, airfields, passenger transport, roads, cycleways, walkways, bridle paths and waterways. The use and development of these resources needs to be integrated with other natural and physical elements of the gulf islands to achieve sustainable management. This part of the Plan seeks to facilitate a sustainable approach to transport, and this will be the cornerstone of council's approach to addressing transport issues throughout the islands.

13.2 Resource management issues

Transport to, from, between and around the islands is a vital issue for residents and visitors alike. It has had, and will continue to have, considerable influence on the character and culture of the islands. It is therefore important that transport issues are robustly addressed in the Plan in a manner that is consistent with other relevant legislation, strategies, policy documents and plans, but which also recognises the unique influence transport issues have on the people and communities of the islands. The following issues are identified for the different modes of transport and associated natural and physical resources.

13.2.1 Water

The waters of the Hauraki Gulf provide strategic linkages between the islands and from the mainland. They form an integral part of the overall transport network of the islands. A number of different types of water transport occur within the Hauraki Gulf. These currently include commuter and visitor ferry links, freight movement, charter boats, recreational boats and cruise ships. While the council's authority under the RMA extends only to mean high water springs, land use decisions impact on the effectiveness and efficiency of water transport. It is therefore important that the council works closely with the Auckland Regional Council, other relevant authorities, passenger transport operators and stakeholders to ensure an integrated and sustainable approach is undertaken.

Principal issues

The significant resource management issues which need to be addressed in the Plan are:

- 1. How to ensure close working relationships between the council and the relevant statutory bodies and stakeholders, who have authority and interests in the coastal marine area, to ensure an integrated and sustainable approach is undertaken to water transport.
- 2. How to protect the character and amenity of the islands while providing the necessary infrastructure to serve the needs of water transport and freight operators and recreational users.

13.2.2 Wharves

Wharves are a significant asset providing access for people, goods and services to and from the islands, as well as being used for boat launching, yachting and recreational fishing. Wharves also often require passenger terminals and connections to other land transport infrastructure such as carparking, bus stations, walkways, cycleways and taxi services to operate efficiently and effectively. While wharves within the Hauraki Gulf are controlled by other parts of the Plan, and the Auckland Regional Plan: Coastal, the connectivity and linkages section must be integrated with these provisions, and ensure that access to and from the wharves operates efficiently and effectively.

Principal issue

The significant resource management issue which needs to be addressed in the Plan is:

• How to ensure that the land transport system that provides for access to wharves within the islands operates effectively and efficiently.

13.2.3 Airstrips and helipads

The council owns and operates two airstrips on Great Barrier. The Plan acknowledges that air travel to Great Barrier is of increasing importance and that Claris airfield in particular plays a significant role in moving people and goods and helps enable the people and communities of Great Barrier to provide for their social and economic wellbeing.

The Plan also recognises the importance of air transport on Waiheke Island serving domestic, commercial and tourism interest. The airfield located at Carsons Road, Waiheke Island is identified on the planning maps.

There are also smaller airstrips and helipads in the islands. Some of these airstrips and helipads provide access to remote locations, or are used in the landform land units for farming operations.

While most visitors and residents access the inner gulf islands through the ferry services, in recent years there has been an increasing demand for tourist and private access via air travel, often helicopter. These sites are often easily accessed by other modes of transport, however, air travel can offer even greater convenience and accessibility. This has led to a proliferation of helipads, particularly in the rural land units, and concerns about the impact on amenity values. Air travel has different effects to land based transport, particularly noise.

Principal issues

The significant resource management issues which need to be addressed in the Plan are:

- 1. How to provide for the effective and efficient operation of airfields used for passenger transport purposes so they can serve the wider community, both now and in the future.
- 2. How to provide for continued private air access to remote locations.
- 3. How to ensure that the adverse effects of air travel are mitigated or avoided, where necessary.
- 4. How to balance the increasing demand for private and commercial air travel to, from and around the gulf islands, whilst protecting amenity values.

13.2.4 Roading

The road network caters for passenger transport, private vehicles, cyclists, pedestrians and recreational pursuits such as horse riding. It is used for access to shopping, employment, education, entertainment, recreation and to access the wharves and airfields that provide for entry and exit to and from the islands. Therefore, it is a very important physical resource. While the quality of the road network is variable it still represents a significant physical resource that must be sustainably managed.

The construction of new roads may give rise to adverse effects, such as sediment runoff from earthworks, stormwater runoff and vegetation removal. The council needs to consider how the construction of new roads will be managed to ensure that the adverse effects are adequately mitigated.

The Plan acknowledges that there are many unformed legal roads, especially on Great Barrier. Many of these unformed legal roads are unlikely to be constructed due to a variety of factors, such as their location, geography and demand. The council must therefore consider how these are addressed in the future.

Principal issues

The significant resource management issues which need to be addressed in the Plan are:

- 1. How to maintain accessibility and mobility while appropriately managing the traffic effects.
- 2. How to manage the construction effects of new roads.
- 3. How to manage the unformed legal roads throughout the islands.

13.2.5 Parking and access

The provision and management of parking, loading and on-site circulation plays a significant role in the ability of people to safely and efficiently access land use activities for work, recreation, shopping and business. It directly impacts on the use of private motor vehicles and cycles as a primary mode of transport for these activities. Adverse effects can occur when the demand for parking for an activity exceeds that provided on-site and there is an overspill of parking on the adjacent roadside. The safe and efficient use and capacity of the road can be adversely affected by parked or manoeuvring vehicles, while the amenity of an area can also be adversely affected by on-street parking. To avoid or reduce these effects, the Plan ensures that adequate on-site parking and loading is provided for all activities. However, the council is mindful that on-site parking can generate adverse effects such as vegetation modification and removal, increased impervious surface areas, reduced private open space, reduced wastewater disposal areas, increased earthworks and sediment runoff. An oversupply of parking can also encourage reliance on private vehicle trips when viable alternative modes of transport are available.

Unrestricted vehicle access to properties located near intersections, or on busy roads with an important through traffic function can adversely affect the efficient functioning of the road network, and give rise to safety issues. Also, many sites on the islands are steep and well vegetated, which can make access difficult. Development of accessways can give rise to adverse effects, such as vegetation removal, earthworks and sediment runoff, and stormwater runoff. Given the need for on-site wastewater disposal and the rural nature of large parts of the islands, the site sizes are relatively large. Dwellings are often located considerable distance from the road, either to maximise views, access to sunlight, or achieve appropriate building platforms which in turn means that accessways are long. It is therefore necessary for council to control accessways to ensure appropriate access is provided, without giving rise to adverse environmental effects.

Principal issues

The significant resource management issues which need to be addressed in the Plan are:

- 1. How to ensure that an appropriate level of on-site parking is provided so that amenity, accessibility and the efficient operation of the transport network is maintained, while not giving rise to adverse effects.
- 2. How to ensure that access to sites does not cause significant adverse effects and that it is not left unrestricted at inappropriate locations.

13.2.6 Cycling, walking and horse riding

The council recognises the important contribution that cycling and walking can make to managing travel demand through its Cycling and Walking Strategy 1998. However, in the islands the sealed carriageway of many roads is not sufficiently wide for safe cycling, and cycling facilities are only provided for in limited locations. For pedestrians, only parts of the islands have footpaths.

The Council also recognises recreational cycling, walking and horse riding are an important form of recreation.

Principal issues

The significant resource management issues which need to be addressed in the Plan are:

1. How to encourage a safe and efficient pedestrian and cycle network in the islands.





2. How to ensure that adequate provision is made for bicycle facilities so that cycling is appropriately recognised and provided for.

13.2.7 Passenger transport

Passenger transport is the principal means of access to the islands from the mainland. It is also an important method of transport around the islands. Existing bus services on Waiheke link with the ferry service. With car travel putting pressure on the existing road network it is important that the Plan integrates land use planning with transport and provides for the efficient and effective operation of passenger transport.

Principal issue

The significant resource management issue which needs to be addressed in the Plan is:

• How to ensure that the importance of passenger transport is recognised in the Plan and its use encouraged throughout the islands.

13.3 **Resource management objectives and policies**

13.3.1 Objective - wharves

To sustainably manage the use and development of the islands' wharves and associated infrastructure, while protecting the character and amenity values of the islands.

Policies

- 1. By recognising and providing for wharves and associated infrastructure at appropriate locations.
- 2. By integrating the land transport network with wharves to ensure accessibility to and from the islands is maintained and enhanced.
- 3. By ensuring that passenger transport is integrated with wharves, where those wharves have a passenger transport focus.

13.3.2 Objective - airstrips and helipads

To sustainably manage the use of the islands' airstrips and helipads and associated infrastructure, while protecting the character and amenity values of the islands.

Policies

- 1. By recognising and providing for the use and development of airstrips used for passenger and goods transport purposes and their associated infrastructure at appropriate locations.
- 2. By avoiding the location of activities sensitive to aircraft noise within the Claris and Okiwi airfield noise contours, unless the adverse effects can be adequately mitigated. At the airfield on Waiheke, adverse effects to the north of the airfield are managed by controlling the number of flight movements.
- 3. By recognising the need for helipads in remote locations, which may be difficult to access by other modes of transport.
- 4. By recognising that airstrips or helipads may be required for farming activities in the landform and rural land units.
- 5. By acknowledging that the gulf islands are a popular tourist destination and that air travel to, from and around the gulf islands is a recognised component of the tourist industry.
- 6. By not providing for helipads in locations that can adversely affect the amenity of surrounding residents.

13.3.3 Objective - roading

To recognise and provide for the existing road system as an important resource for an integrated transport network, while managing it to ensure the adverse effects on the surrounding environment are minimised.

Policies

- 1. By providing for and enhancing the road network to ensure it is safe, effective and efficient for vehicles, cyclists and pedestrians.
- 2. By reducing conflicts between vehicles, pedestrians and cyclists around key community focal points, such as wharves, commercial centres, schools and other public facilities.
- 3. By requiring a low impact design approach for new roads.
- 4. By continuing the council's programme for legalising roads.
- 5. By adopting and applying a functional road classification to roads on Waiheke to control access at specified locations.
- 6. By discouraging traffic generating activities in environments where they would have significant adverse effects.

13.3.4 Objectives - parking and access

13.3.4.1 Objective

To ensure the impact of activities on the safety and efficiency of the road network is addressed while avoiding adverse effects on the environment.

Policies

- 1. By requiring sufficient on-site parking to meet the demand generated by different activities.
- 2. By ensuring that there is not an oversupply of on-site parking, which can encourage traffic generation and result in unnecessary on-site modification.
- 3. By encouraging travel management plans to reduce the adverse effects of travel from new development.
- 4. By placing an upper limit on the number of on-site parking spaces which can be provided as of right to avoid the adverse effects associated with oversupply.

13.3.4.2 Objective

To ensure access to sites is provided at appropriate locations, while avoiding or mitigating adverse effects.

Policies

- 1. By controlling access at specific locations to ensure vehicle, pedestrian and cycle safety.
- 2. By controlling access gradients to avoid adverse environmental effects, such as sediment and stormwater runoff, safety, vegetation removal, stability and visual and amenity impacts.
- 3. By requiring a low impact design approach for accessways.
- 4. By requiring roadside parking platforms rather than accessways where access may give rise to significant adverse environmental effects.
- 5. By encouraging stable gradients for on-site accessways, and for the land on the adjacent road, to reduce erosion and sedimentation of waterways and the coastal environment.
- 6. By encouraging shared driveways where possible.





7. By acknowledging that all terrain vehicles can provide adequate access without needing to comply with access gradients.

13.3.5 Objectives - cycling, walking and horse riding

- 1. To improve cycling and pedestrian access to key community focal points such as residential areas, wharves, commercial centres, schools, and other public facilities.
- 2. To enhance the opportunities for recreational cycling, walking and horse riding.

Policies

- 1. By recognising that the road network must provide for pedestrians and cyclists as well as vehicles.
- 2. By encouraging the establishment of cycle facilities and cycleways, especially around key community focal points and public facilities.
- 3. By providing for the safe and efficient movement of pedestrians, especially around key community focal points and public facilities.
- 4. By considering cycling and walking issues and bridle paths when assessing subdivision applications.
- 5. By recognising and providing for recreational cycling, walking and horse riding.

13.3.6 Objective - passenger transport

To recognise and provide for passenger transport to, from and around the islands.

Policies

- 1. By continuing to improve passenger transport facilities.
- 2. By providing passenger transport facilities that integrate all transport modes.
- 3. By giving priority to public passenger transport where appropriate.
- 4. By working with transport providers and authorities to encourage greater connectivity between public passenger transport routes.

13.4 Resource management strategy

13.4.1 Context

This part of the Plan focuses on matters that are within the domain of resource management. The measures adopted within this part of the Plan need to complement and help give effect to the relevant regional plans and strategies, as well as the council's transport strategy - Connecting People and Places, and the Gulf Transport Strategy. In accordance with these other plans and strategies, the Plan adopts measures that integrate planning, transport and the environment, improve energy efficiency and accessibility and encourage a multi modal approach to transport.

13.4.2 Wharves

The commercial 7 (wharf) and Matiatia land units provide the relevant land use provisions for the land behind the wharves throughout the islands. As wharves are a vital component of the transport infrastructure it is important that this part of the Plan is consistent and integrated with the relevant provisions that control wharves elsewhere within the Plan.

13.4.3 Airstrips and helipads

The council has included within the Plan designations for the commercial airfields on Great Barrier. It may also investigate identifying appropriate sites for helipads on inner islands such as Rakino that do not have regular ferry services. This will provide for their ongoing operational and future development requirements and ensure they are appropriately recognised and provided for in the Plan. Private helipads and airstrips may also be necessary in some remote locations where access cannot easily be obtained by conventional means. However, the Plan restricts helipads in areas that are easily accessible by more conventional means of transport, and where there is the potential to adversely affect amenity values. The Plan also acknowledges that helicopters and aeroplanes can be important for pastoral farming and horticultural activities and that air travel is a recognised component of the tourism industry.

13.4.4 Roading

While the roading network is of variable quality it is a significant resource that needs to be managed in an efficient and effective manner to ensure good accessibility. To achieve sustainable management of this resource a roading hierarchy has been developed to recognise each road's function. The provisions associated with the roading hierarchy will only apply to Waiheke.

The hierarchy comprises primary, secondary and local roads. The classification of the roads determines their management. The higher the classification the more priority is given to the movement of through traffic and, conversely, the lower the classification more priority is given to local access. The higher order roads can be expected to cater for higher traffic flows.

The road classification is as follows:

1. Primary roads

These carry the major traffic volumes through the islands.

2. Secondary roads

These roads collect traffic from local roads and distribute traffic from primary roads.

3. Local roads

The main function of local roads is to give access to adjacent land uses and they have limited through traffic.

All primary, secondary and local roads on Waiheke are identified as such on the planning maps.

The main outcome of the road classification is that it will provide the basis for rules controlling access to be applied to nearby land use activities. This will control the adverse effects of those activities on the safe and efficient operation of the road network.

For new road construction, a low impact design approach will be considered as outlined in the ARC Technical Publication 124 Low Impact Design Manual for the Auckland Region 2000.

13.4.5 Parking and access

In general, all new developments and new activities in existing buildings will be required to provide adequate on-site parking. However, not all activities and developments will be able to, or indeed need to provide the required parking taking into account their particular characteristics. Given the adverse effects of high numbers of private vehicle trips on parts of the road network and surrounding environment, the council seeks to reduce reliance on these trips and encourage alternative modes of transport wherever possible (eg passenger transport, cycling, walking). Because travel distances are considerable on some of the islands and alternative modes are not always available or viable, there will continue to be a certain level of reliance on private vehicle trips. Where activities can practicably be accessed using alternative modes of transport, however, the need for on-site car parking reduces. In these circumstances an oversupply of on-site parking is wasteful of land resources, can adversely affect amenity values and may only encourage continued reliance on private vehicle trips when viable alternatives are available. Through the resource



consent application process on-site parking requirements may be reduced or waived where minimal adverse effects can be shown.

Depending on their scale and location, parking areas can have adverse effects on the local environment in terms of increased traffic congestion, delays, decreased safety, noise and visual intrusion. For that reason limits have been placed on the scale of carparks provided for as permitted activities, with the individual effects of larger scale parking areas required to be assessed in terms of the adjoining road network, safety, and amenity values.

Again, the council seeks to reduce reliance on private vehicle trips and encourage alternative modes of transport wherever possible. An oversupply of on-site parking may only encourage continued reliance on private vehicle trips when viable alternatives are available. The consent process will consider the need for larger scale parking areas, and the extent to which the proposed activity could practicably be accessed using alternative modes of transport (eg passenger transport, cycling, walking) with the potential for reducing the number of on-site parking spaces required.

The steepness of site access will be controlled, and where access causes significant adverse effects the council may require a roadside parking platform instead of an accessway. Alternatively, the Plan enables access with quad bikes, or similar vehicles, that does not comply with the access gradients. Access will also be controlled where any primary road intersects another primary road or a secondary road. Vehicle access from the carriageway to the property boundary (apart from the defined road boundary on Waiheke) is also controlled through council's vehicle crossing permits (or equivalent) and the relevant engineering standards at that time. However, as with on-site access the policy framework encourages stable access gradients both on and off site.

The council acknowledges that some sites in the gulf islands have problems with access. Where this occurs the council will work with property owners to resolve those access issues.

13.4.6 Cycling and walking

Accessibility means access to different transport options as well as access to destinations. It is important that the Plan considers cycling and pedestrian access to key community focal points such as residential areas, wharves, commercial centres, schools, and other public facilities. The policies require the council and applicants to consider cycling and walking issues in conjunction with subdivision. The importance of recreational cycling, walking and horse riding is also recognised.

13.4.7 Passenger transport

The Plan acknowledges that an integrated passenger transport system can reduce traffic congestion at key locations, increase efficiency and access to the islands and increase its attractiveness as a location. Although the council has limited control over the provision of the passenger transport system, the Plan's objectives and policies support its efficient and effective operation. Where efficient and effective passenger transport is available, the council will consider reducing the requirement for on-site carparking. The Plan also requires an assessment where larger parking areas (for over 25 vehicles) are proposed. As part of that assessment the council will consider opportunities for reducing the number of parking spaces. Excess parking can create unnecessary vehicle trips.

13.4.8 Travel demand management

Travel demand management refers to initiatives (excluding the provision of major transport infrastructure) to modify travel decisions so that more desirable transport, social, economic or environmental objectives can be achieved, and the adverse effects of travel can be reduced. The Plan acknowledges that travel demand management can be a useful tool for reducing the demand for travel, particularly for private vehicles, and providing a wider range of travel choices. The requirement to consider travel demand management initiatives







through the resource consent process will help contribute to a sustainable approach to transport.

13.4.9 Roles and responsibilities

The ARC has specific roles and responsibilities in relation to transport and the coastal marine area. This part of the Plan should, subject to the RMA, be consistent with the ARC's strategies, and give effect to the relevant statutory documents.

The Auckland Regional Transport Network Limited (ARTNL) is responsible for developing and maintaining certain aspects of ferry transport infrastructure in the Auckland region.

The Auckland Regional Transport Authority (ARTA) is responsible for the operational planning of integrated road and passenger transport infrastructure and services for the region; the funding of Auckland transport projects and services including contracting of passenger transport services; and implementing operational plans through the regional land transport programme.

13.4.10 Construction, maintenance and upgrade of the existing road network

Rules relating to the construction, maintenance and upgrade of the existing road network are contained within part 5 - Network utility services.

13.5 Rules - notification requirements

Within this part of the Plan, except as provided for by section 95A(4) of the RMA, applications for a resource consent for restricted discretionary activities will be considered without public notification or the need to obtain written approval of or serve notice on affected persons (in accordance with section 95A(3) and 95B(2) of the RMA).

13.6 Rules - site access

13.6.1 Vehicle access - gradient

The following is a permitted activity:

• Any accessway no steeper than 1 in 6.

The following is a restricted discretionary activity:

• Any accessway steeper than 1 in 6.

Exception

An accessway may be steeper than 1 in 6 as a permitted activity when:

- 1. It is an accessway for quad bikes or similar; and
- 2. It is provided from a parking platform on the roadside to the dwelling.

Note: Where the above exception does not apply the normal site access controls outlined in rule 13.6.1 do apply.

Matters of discretion

When considering an application for any accessway steeper than 1 in 6, the council has restricted its discretion to considering the following matters:

- Whether a low impact design approach has been used.
- Whether construction of the accessway requires the modification or removal of protected vegetation.
- Whether there are any earthworks required for establishment of the accessway and any subsequent sediment runoff.
- The extent to which stormwater runoff can be avoided, or mitigated.

- Whether there are adverse visual and amenity issues associated with the accessway.
- Whether the materials used give rise to reflectivity issues.
- Whether the accessway gives rise to geotechnical or stability issues.
- · Whether the accessway gives rise to any safety issues.
- Whether the location and design of the proposed access to the site gives rise to traffic or pedestrian safety considerations.

Where the adverse effects associated with establishing access to a site are significant, the council may as part of any resource consent process, require the applicant to provide a roadside parking platform rather than an accessway.

Notification requirements

For notification requirements, refer clause 13.5.

13.6.2 Vehicle access near intersections - defined road boundary

Construction of any vehicle access across the 'defined road boundary' as described below, and as shown on figure 13.1: Defined road boundary, is a restricted discretionary activity. This rule applies to:

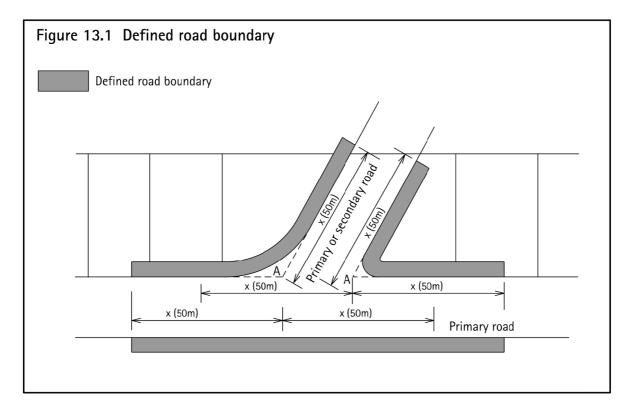
- 1. Any access from a primary road boundary, which is within 50m of an intersection with any other primary road boundary. Refer to figure 13.1.
- 2. Any access from a primary road boundary, which is within 50m of an intersection with any secondary road boundary. Refer to figure 13.1.
- 3. Any access from a road boundary opposite any of the above road boundaries.

Note: The above distances will be measured as illustrated by figure 13.1.

Matters of discretion

When considering an application to construct a vehicle access across the 'defined road boundary', the council has restricted its discretion to the following matters:

- The extent to which there are existing traffic problems on adjacent roads.
- Whether the access is likely to cause traffic congestion and/or conflict between pedestrian, cyclists and vehicles.





- Whether the location of the access will allow for adequate sight distances, or exacerbate
 present congestion and traffic safety problems caused by ingress and egress of
 vehicles.
- Whether the accessway will be sufficiently separated from pedestrian and cycle access to ensure safety of pedestrians and cyclists.

Note: Vehicle crossing permits will also be required from council for vehicle crossings between the carriageway and the property boundary.

Notification requirements

For notification requirements, refer clause 13.5.

13.7 Rules - parking and loading

13.7.1 Provision of parking and loading spaces

The following is a restricted discretionary activity:

Any activity that does not comply with the parking and loading rules.

[new text to be added]



PM 14

13.7.3 Number of loading spaces to be provided

With the exception of service stations and truck stops, every owner or occupier who constructs, substantially reconstructs, or adds to any building in the commercial 1-7 or Matiatia land units, or any activity elsewhere which generates delivery trips by heavy vehicles, must provide off-road loading spaces in accordance with table 13.2: Number of loading spaces to be provided.

For the purposes of this rule, truck stops are stand alone facilities for the refuelling of heavy vehicles. It excludes facilities for the retail sale or hire of any goods, or for the mechanical repair and servicing of motor vehicles.

1. Industry, wineries and retail premises					
Gross floor area of activity Number of on-site loading spaces to be provided					
0 - 5,000m ²	1 space				
5,001 - 10,000m ²	5,001 - 10,000m ² 2 spaces				
Over 10,000m ² 2 spaces plus 1 space for every additional 5,000m ² of gross floor area					
2. Offices, visitor accommodation, healthcare services and other activities not mentioned in (1) above					
Gross floor area of activity	Number of on-site loading spaces to be provided				
0 - 20,000m ² 1 space					
20,001 - 50,000m ² 2 spaces					
Over 50,000m ² 2 spaces plus 1 space for every additional 25,000m ² of gross floor area					
3. Service stations and truck stops					
No loading space is required where it can be demonstrated that there is adequate space on the forecourt of the					

Table 13:2: Number of loading spaces required

No loading space is required where it can be demonstrated that there is adequate space on the forecourt of the service station or truck stop for loading activities to take place without adversely affecting vehicle manoeuvring on the site.

13.7.4 Assessment and formation of parking and loading areas

All parking and loading spaces, apart from parking that services a single dwelling on a site, must comply with the following rules. Non-compliance with any of these rules is a restricted discretionary activity.

1. Fractional spaces

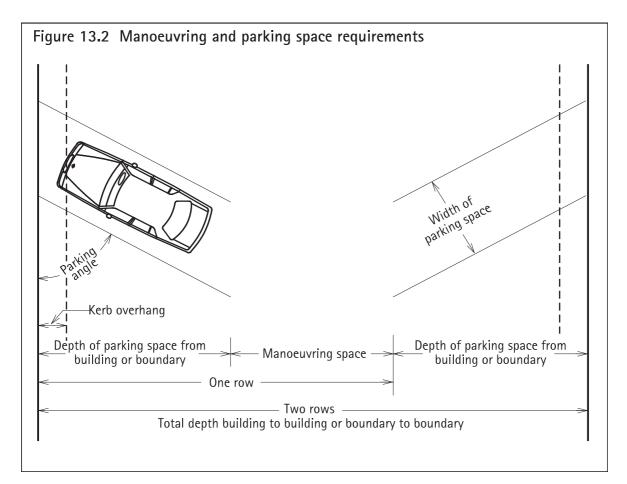
Where an assessment of the required parking and loading standards results in a fractional space, any fraction under one half will be disregarded and any fraction of one half or more will be counted as one space.

2. Size of and access to parking and loading spaces

Every parking and loading space must:

- a. Comply with the dimensions in figure 13.2: Manoeuvring and parking space requirements, table 13.3 Dimensions for manoeuvring and parking spaces and figure 13.3: Preferred design envelope around parked vehicle. Parking spaces that comply with the preferred design envelope of figure 13.3 are considered to comply with the requirements of figure 13.2 and table 13.3.
- b. Provide parking spaces of larger dimensions than those specified in (a) above for use by disabled persons. Parking spaces which meet the requirements of NZS 4121:2001 Design Access and Mobility: Buildings and Associated Facilities will be considered to meet this requirement.
- c. Be provided with such access drives and aisles as are necessary for ingress and egress of vehicles to and from the road, and for the manoeuvring of vehicles within the site. In determining the extent of area required for manoeuvring space, the council will be guided by figure 13.4: 90 percentile car tracking curves and figure 13.5: 90 percentile truck tracking curves.

In applying the tracking curves:





- The clearances identified in figures 13.4 and 13.5 must be maintained between the vehicle tracking area curve and any fixed object.
- For public and customer carparking, the 90 percentile tracking curves will apply.
- d. Be located on the same site as the activity to which it relates, be available at all times and have adequate useable access to that activity or building. Each loading space must be adjacent to an adequate area for goods handling and must be convenient to any service area.

3. Formation of parking and loading spaces

The whole of the parking and loading space or spaces, access drives, manoeuvring areas and aisles must, before the commencement of the activity to which those parking and loading spaces relate, and for as long as that activity is continued, be formed, provided with an all weather surface, drained, marked out or delineated, and maintained.

4. Availability of parking and loading spaces

Required parking areas must be kept clear and available at all times, free of charge and impediment, for vehicles used in conjunction with the particular activity to which the parking spaces relate on the site, and must not be used for the deposit or storage of any goods or materials or for any other purpose.

5. Screening of spaces

Screening must be provided where four or more outdoor parking spaces provided on a site are adjacent to or visible from land which is in the island residential or open space land units or in a settlement area. The spaces must be screened from the land in the island residential or open space land units or settlement areas by:

- a. A solid wall or fence not less than 1.8m in height, built of concrete, brick, stone, timber or other solid material, or;
- b. Densely planted indigenous vegetation which is capable of reaching a minimum height of 1.8m and will screen the parking spaces throughout the year.

6. Kerbs

Where a parking or manoeuvring area on Waiheke is adjacent to a road, then a kerb or similar barrier, not less than 150mm high and at least 600mm from the road boundary, must be provided on those parts of the frontage not used for vehicular access.

Table 13.3: Dimensions for manoeuvring and parking spaces

All dimensions are in metres

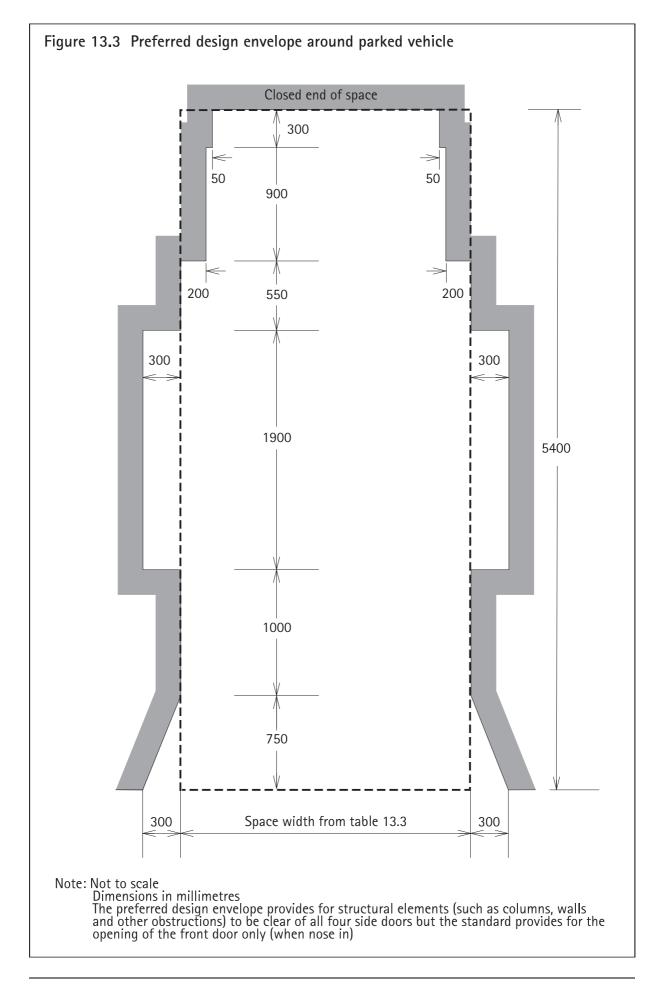
Parking angle	Width of parking space	Kerb overhang	Depth of parking space	Manoeuvring space	Total depth one row	Total depth two rows
90°	2.5	1.0	4.9	8.1	13	17.9
	2.6	1.0	4.9	7.1	12	16.9
	2.7	1.0	4.9	6.7	11.6	16.5
	<u>></u> 2.75	1.0	4.9	6.6	11.5	16.4
75°	2.4	1.0	5.2	6.5	11.7	16.9
	2.5	1.0	5.2	6.0	11.2	16.4
	2.6	1.0	5.2	5.7	10.9	16.1
	2.7	1.0	5.2	5.0	10.2	15.4
	<u>></u> 2.75	1.0	5.2	4.3	9.5	14.7

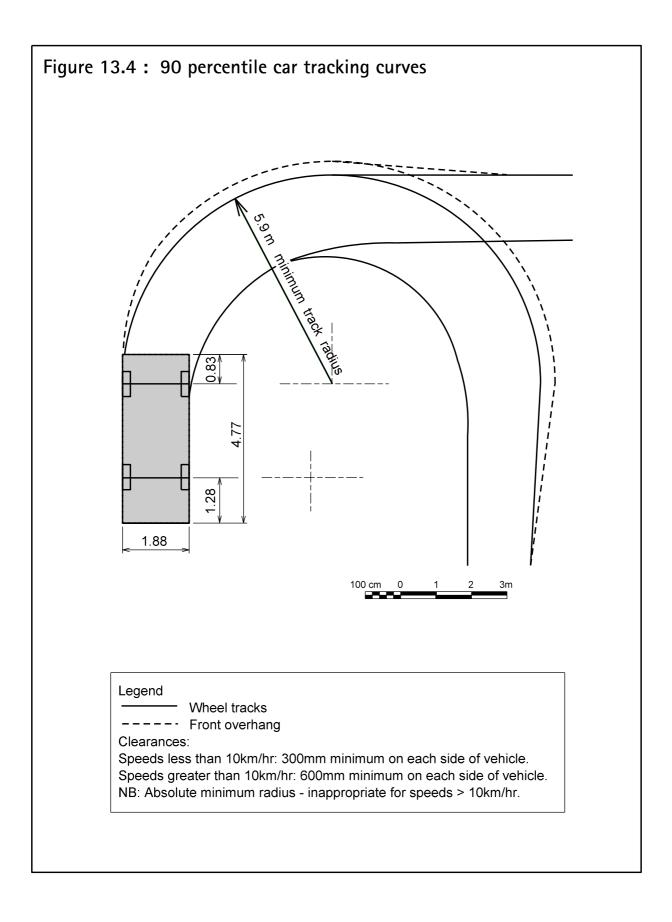


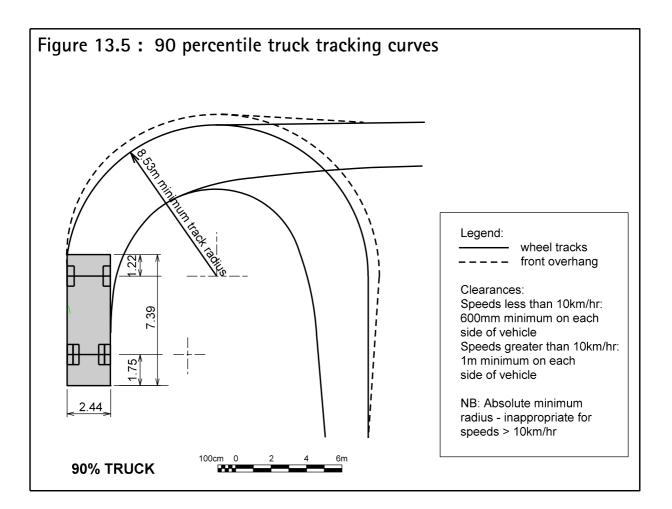
Parking angle	Width of parking space	Kerb overhang	Depth of parking space	Manoeuvring space	Total depth one row	Total depth two rows
60°	2.4	1.0	5.2	4.6	9.8	15.0
	2.5	1.0	5.2	4.1	9.3	14.5
	2.6	1.0	5.2	3.5	8.7	13.9
	2.7	1.0	5.2	3.3	8.5	13.7
	<u>></u> 2.75	1.0	5.2	3.2	8.4	13.6
45°	2.4	0.8	4.9	2.9	7.8	12.7
	2.5	0.8	4.9	2.7	7.6	12.5
	2.6	0.8	4.9	2.5	7.4	12.3
	2.7	0.8	4.9	2.4	7.3	12.2
	<u>></u> 2.75	0.8	4.9	2.3	7.2	12.1
30°	2.4	0.6	4.0	2.4	6.4	10.4
	2.5	0.6	4.0	2.4	6.4	10.4
	2.6	0.6	4.0	2.4	6.4	10.4
	2.7	0.6	4.0	2.3	6.3	10.3
	<u>></u> 2.75	0.6	4.0	2.3	6.3	10.3
Parallel	5.9	0.4	2.5	3.6	6.1	8.6
	6.1	0.4	2.5	3.3	5.8	8.3
	6.3	0.4	2.5	3.0	5.5	8.0

Notes:

- 1. This table should be used in conjunction with figure 13.2: Manoeuvring and parking space requirements.
- 2. Minimum aisle widths are 3.5m for a one-way aisle, and 5.5m for a two-way aisle. Where an aisle serves more than 50 spaces, it should be designed as a circulation route in which case the minimum width for a two-way aisle increased to 6.5m.
- 3. Stall widths must be increased by 0.3m where they abut obstructions such as columns or walls.
- 4. All overhang areas must be kept clear of objects greater than 150mm in height.
- 5. Where parallel end spaces have direct access through the end of the stall the length of the stall may be reduced to 5.4m.
- 6. One-way traffic is assumed for angle spaces.
- 7. Parking spaces must have a height of at least 2.3m over the full area of the space, except where special provision is made to divert overheight vehicles, in which case the minimum height may be reduced to 2.1m.
- 8. Parking spaces that comply with the preferred design envelope of figure 13.3 are considered to comply with the parking spaces dimensions in table 13.3.







13.7.5 Matters of discretion for a reduction in parking and loading spaces

When considering an application to reduce the number of parking and loading spaces, the council has restricted its discretion to considering the following matters:

- The availability of alternative modes of transport for accessing the site.
- The effects of constructing the spaces for which a reduction is sought including any requirements for earthworks, vegetation clearance, or other modification of natural features.
- Any travel demand management measures proposed.
- The likely demand for the spaces.
- The physical practicality of providing the required spaces, including any effect on the ability to provide on-site effluent disposal.
- The availability of alternative spaces in the vicinity.
- Any opportunities for sharing spaces with other users.

Assessment criteria

PM 14

The council's assessment of an application for a reduction in parking and loading spaces will consider the following matters:

1. Whether it can be demonstrated that a substantial number of customers or users of the proposed activity will access the site by using public transport, car-pooling, taxis, cycling, or walking. Where an applicant can demonstrate that cycle facilities are needed and will be used, a reduction of 1 parking space for every 8 spaces required may be approved where the applicant provides enclosed secure parking facilities (eg bike lockers) for at least five bicycles.

- 2. Whether provision of the required number of spaces would necessitate the removal or modification of significant vegetation or other significant natural features on the site and/or require substantial earthworks having the potential for adverse land stability, visual and landscape, and sediment runoff effects.
- 3. Whether the application of any travel demand management measures initiated by the applicant can demonstrably reduce the requirement for on-site parking.
- 4. Whether a demonstrably less than normal demand for parking or loading will be generated by the proposal eg due to specific business practice, operating method (including the provision of dedicated transport to/from the site by the operator), type of customer.
- 5. Whether provision of the required number of spaces would compromise the ability to provide adequate on-site effluent disposal due to the impervious surface required for parking purposes.
- 6. Whether or not it is physically practicable to provide the required number of spaces on site in terms of the existing location of buildings, availability of access to the road, and other similar matters.
- 7. Whether there is an adequate alternative supply of parking in the vicinity eg public carpark, formed angle parking on adjacent roads. In general on-road parallel parking, particularly in residential streets or roads with an important through-traffic function in the roading hierarchy, is not considered a viable alternative.
- 8. Whether there is an accessible and adequate on-road loading space in close proximity or the ability to create such a loading space.
- 9. Whether other activities on the same or nearby sites operate at different times and can share car parking and/or loading spaces. In such a situation the council will require a legal agreement between the applicant and owner of the site(s) confirming such an arrangement.

Notification requirements

For notification requirements, refer clause 13.5.

13.8 Rules - helipads and airstrips

13.8.1 Permitted activities

- 1. Helicopters or aircraft involved in emergency, police or rescue operations.
- 2. The existing Claris and Okiwi airstrips.
- 3. Landing areas in landforms 1 (coastal cliffs), 3 (alluvial flats), 5 (productive land), 6 (regenerating slopes) and 7 (forest and bush areas) where they are used for pastoral farming or horticultural purposes.
- 4. Any helicopter take-off or landing for the purposes of providing access to coastal fishing locations (excluding Waiheke Island) provided that:
 - a. the helicopter is at all times more than 1000m from any dwelling; and
 - b. there are no more than three inward and three outward movements in a seven day period.
- 5. Any helicopter take-off or landing for the purposes of providing access for the incidental maintenance of network utilities provided that there are no more than three inward and three outward movements in a seven day period.

13.8.2 Restricted Discretionary activities

Helipads and airstrips, (other than those permitted in rule 13.8.1) where:

- 1. There is no more than one helipad or airstrip per Site or for Pakatoa and Rotoroa Islands, there is no more than one helipad or airstrip per island;
- 2. The noise emissions from use of the airstrip comply with the following noise limits measured at or within the notional boundary of any noise sensitive activity (not on the same site):
 - a. Ldn 50dBA (3 day rolling average where, as each new consecutive day is included in the calculated average, the last day of the period is deleted)
- 3. The noise emissions from use of the helipad comply with the following noise limits measured at or within the notional boundary of any noise sensitive activity (not on the same site):
 - a. Ldn 50dBA

Matters for discretion

When considering an application to establish a helipad or airstrip, the council has restricted its discretion to the following matters:

- Noise effects
- The visual effect of any earthworks or retaining structures required to establish a helipad or airstrip.

Note: other land use consents may be required under part 10c.

Assessment Criteria

When considering the above matters of discretion, the council will have regard to the following assessment criteria:

- 1. The effects of noise received at or within the notional boundary of the noise sensitive activities;
- 2. The cumulative noise levels received at or within the notional boundary of any noise sensitive activity generated by use of the proposed helipad or airstrip along with any other consented or permitted landing area;
- 3. The adverse visual or amenity effects resulting from the type and size of the facility to be provided.
- 4. Whether the noise generated by use of the proposed helipad or airstrip can be adequately mitigated so as not to give rise to adverse noise and amenity effects, including appropriate controls over:
 - the type of helicopter(s)
 - the flight procedure, (flight track *I* path, ground idling, hovering)
 - the hours of operation and frequency of movements
 - the location of helipad or airstrip.
- 5. Proposed consent conditions which provide for recording, monitoring, reporting and review.

All helicopter noise shall be measured and assessed in accordance with NZS 6807:1994 Noise Management and Land Use Planning for Helicopter Landing Areas.

For the purpose of rule 13.8, the definition of notional boundary in part 14 is extended to include any building used for a noise sensitive activity and is not limited to dwellings.

Notification requirements

For notification requirements, refer clause 13.5.

13.8.3 Discretionary activities

Any helipad or airstrip that does not comply with rules 13.8.1 or 13.8.2.

13.8.4 Assessment criteria for discretionary activities

The council's assessment of an application for a airstrip as a discretionary activity will include consideration of the matters set out in 13.8.2 and the following matters:

- 1. The extent to which the helinoise boundary meets or exceeds the limits of acceptability of table 1 of NZS 6807:1994 Noise Management and Land Use Planning for Helicopter Landing Areas.
- The extent to which the airnoise boundary meets or exceeds the recommended noise control criteria of table 1 of NZS 6805:1992 Airport Noise Management and Land Use Planning.
- 3. The tourism benefits that may accrue from the helipad or airstrip.

The council's assessment of an application for a helipad as a discretionary activity will include consideration of the matters set out in 13.8.2 and the following matters:

- 1. The extent to which the helinoise boundary meets or exceeds the limits of acceptability of Rule 13.8.2(3).
- 2. The tourism benefits that may accrue from the helipad or airstrip.

Note: The council intends to investigate identifying a specific helipad site on Rakino. A time limit should therefore be considered for any resource consent that may be granted for a helipad on Rakino where this occurs prior to the council identifying a specific site.